S92

LANDSCAPE DESIGN FOR

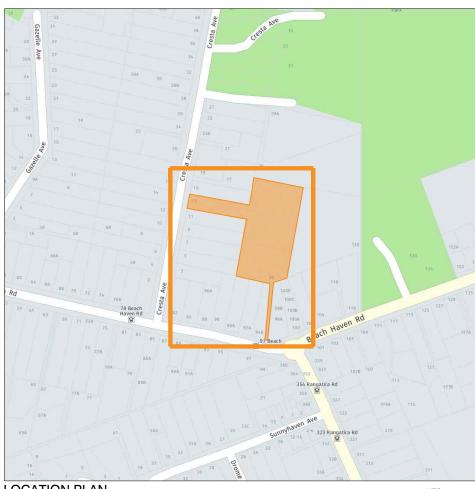
BEACH HAVEN RD 96 96 BEACH HAVEN RD, BEACH HAVEN

September 2022

PREPARED FOR

DA SILVA BUILDERS

ISSUED: 6 September, 2022



LOCATION PLAN

BASE PLAN PROVIDED BY BREWER DAVIDSON | 2022-09
DISCLAIMER: THIS CONCEPT IS SUBJECT TO FURTHER PLANNING, SURVEYING AND ENGINEERING FEASIBILITY INVESTIGATIONS.
THIS DOCUMENT MAY BE DERIVED FROM INACCURATE SOURCE INFORMATION.
VERIFY & CHECK ALL DIMENSIONS & CONDITIONS &/OR OMISSIONS PRIOR TO CONSTRUCTION
ALL IMAGES USED ARE FOR ILLUSTRATIVE PURPOSES ONLY. IMAGES ARE INDICATIVE OF THE FORM, QUALITY, AND STYLE
OF THE PLANT OR MATERIAL AND MAY NOT REPRESENT WHOLLY THE ACTUAL IMPROVEMENTS AND FURNISHINGS AT A DEVELOPMENT
INDIVIDUAL FEATURES AND COLOURS MAY VARY, AS MAY LAYOUTS. PLANTS MAY ALSO BE SUBJECT TO AVAILABILITY

DRAWING LIST						
DWG NO.	SHEET TITLE	SHEET TITLE REV. ISSUED		COMMENTS		
L000	COVER PAGE	Ø	2022-09-06			
L200	SITE OVERVIEW	Ø	2022-09-06			
L201	GA01 - CRESTA AVE	Ø	2022-09-06			
L202	GA02 - BUILDING A	Ø	2022-09-06			
L203	GA03 - BUILDING B	Ø	2022-09-06			
L204	GA04 - BUILDING C	Ø	2022-09-06			
L205	GA05 - BUILDING D	Ø	2022-09-06			
L206	GA06 - BEACH HAVEN RD ACCESS	Ø	2022-09-06			
L300	FENCING OVERVIEW	Ø	2022-09-06			
L301	FENCING - CRESTA AVE	Ø	2022-09-06			
L302	FENCING - BUILDING A	Ø	2022-09-06			
L303	FENCING - BUILDING B	Ø	2022-09-06			
L304	FENCING - BUILDING C	Ø	2022-09-06			
L305	FENCING - BUILDING D	Ø	2022-09-06			
L306	FENCING - BEACH HAVEN RD	Ø	2022-09-06			
L600	INDICATIVE TREE & SCREEN PALETTE	Ø	2022-09-06			
L601	INDICATIVE SHRUB PALETTE	Ø	2022-09-06			

PLANNING NOTES:

SITE ADDRESS 96 Beach Haven Road Beach Haven 0626 13 Cresta Avenue Beach Haven 0626

LEGAL DESCRIPTION Lot 1 DP 157383 Lot 2 DP 157383 NA94C/260 NA94C/261 TITLE SITE AREA 2251m² 4896m²

ZONE Residential - Single House Zone

OVERLAYS

Macroinvertebrate Community Index - Urban CONTROLS

DESIGNATIONS Airspace Restriction Designations

- ID 4311, Defence purposes - protection of approach and departure paths (Whenuapai Air Base)

BUILDING HEIGHT: 2.5m & 45° HIRB

YARDS Front: 3m; Side: 1m; Rear: 1m COVERAGE

Impervious max. 60% Building max. 35%

Paved

Landscape min. 40%, Front yard min. 50%

FENCES Front: 1.4m OR 1.8m @ 50% Rear: 2m

CLIMATE ZONE EARTHQUAKE ZONE EXPOSURE ZONE RAINFALL RANGE 80 - 90 WIND REGION HIGH WIND ZONE WF11 ECOLOGICAL ZONE NOTES: OLFP

NOT FOR CONSTRUCTION

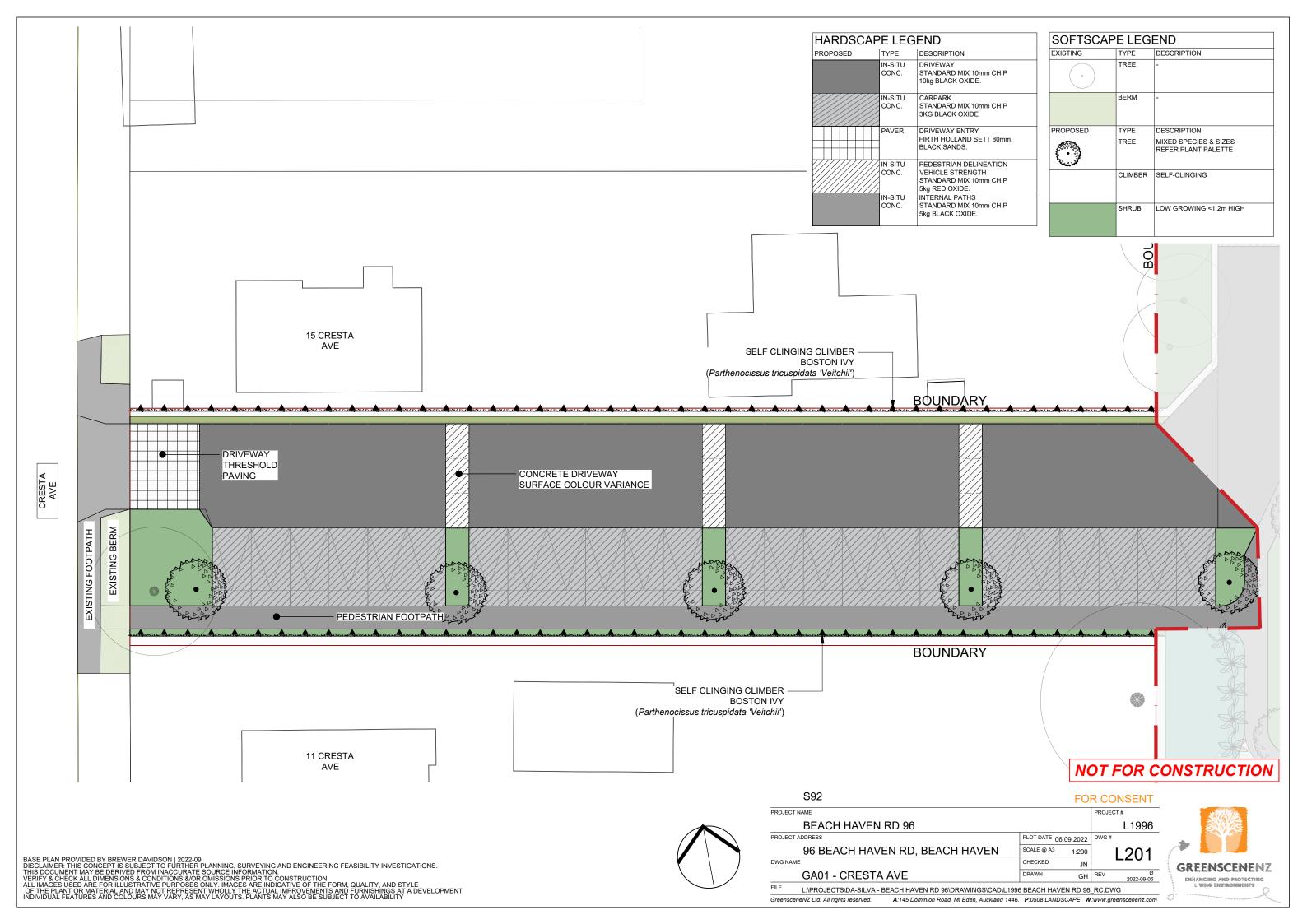
S92 **FOR CONSENT**

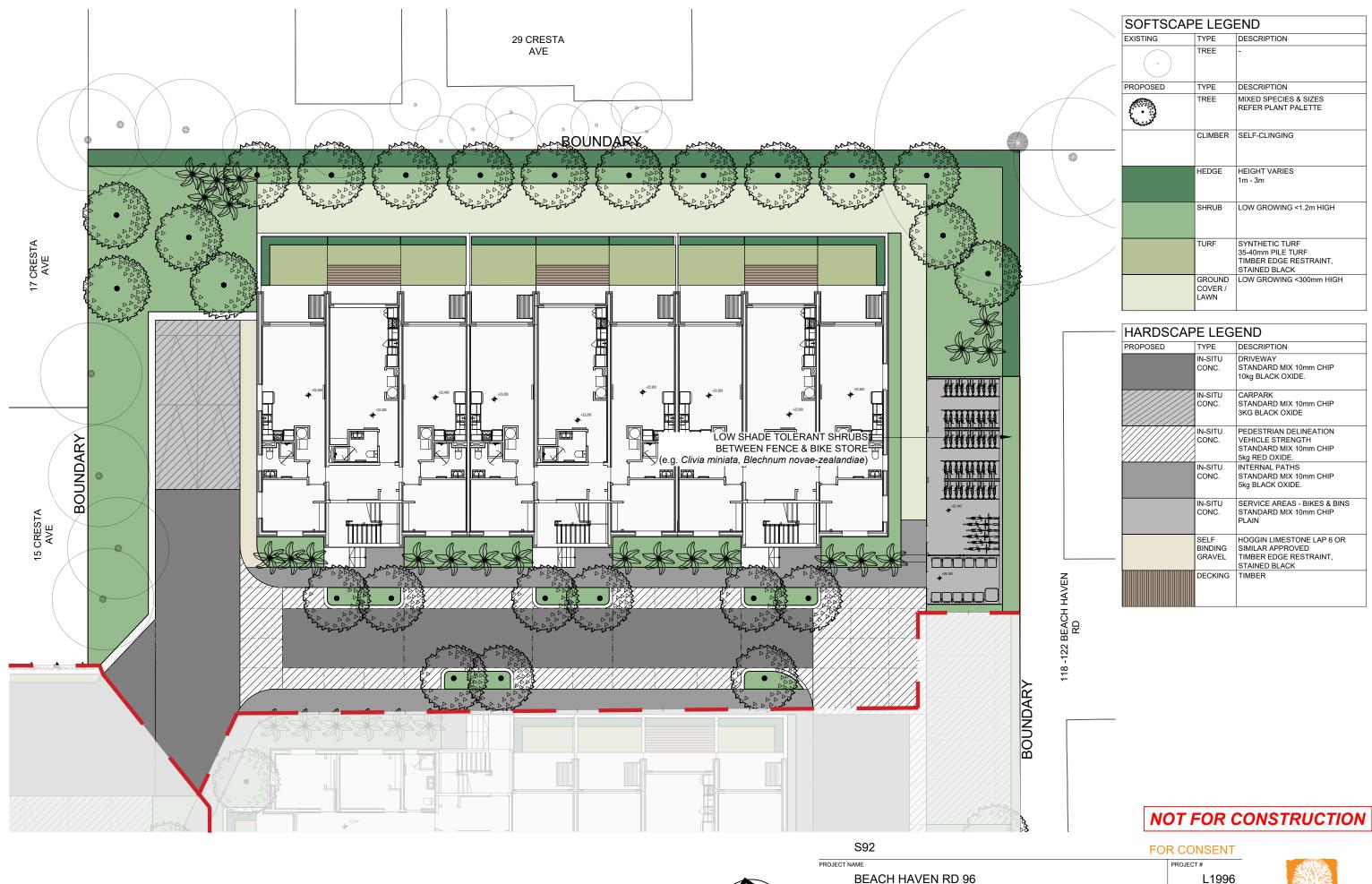
		10	1100	JINOLINI
PROJECT NAME			PROJE	CT#
BEACH HAVEN RD 96				L1996
PROJECT ADDRESS	PLOT DATE 06.0	09.2022	DWG#	
96 BEACH HAVEN RD, BEACH HAVEN	SCALE @ A3			1.000
DWG NAME	CHECKED	JN		LUUU
COVER PAGE	DRAWN	GH	REV	Ø 2022-09-06



L:\PROJECTS\DA-SILVA - BEACH HAVEN RD 96\DRAWINGS\CAD\L1996 BEACH HAVEN RD 96_RC.DWG A:145 Dominion Road, Mt Eden, Auckland 1446. P:0508 LANDSCAPE W:www.greenscenenz.com







BASE PLAN PROVIDED BY BREWER DAVIDSON | 2022-09
DISCLAIMER: THIS CONCEPT IS SUBJECT TO FURTHER PLANNING, SURVEYING AND ENGINEERING FEASIBILITY INVESTIGATIONS.
THIS DOCUMENT MAY BE DERIVED FROM INACCURATE SOURCE INFORMATION.
VERIFY & CHECK ALL DIMENSIONS & CONDITIONS &/OR OMISSIONS PRIOR TO CONSTRUCTION
ALL IMAGES USED ARE FOR ILLUSTRATIVE PURPOSES ONLY. IMAGES ARE INDICATIVE OF THE FORM, QUALITY, AND STYLE
OF THE PLANT OR MATERIAL AND MAY NOT REPRESENT WHOLLY THE ACTUAL IMPROVEMENTS AND FURNISHINGS AT A DEVELOPMENT
INDIVIDUAL FEATURES AND COLOURS MAY VARY, AS MAY LAYOUTS. PLANTS MAY ALSO BE SUBJECT TO AVAILABILITY



FILE
L:\PROJECTS\DA-SILVA - BEACH HAVEN RD 96\DRAWINGS\CAD\L1996 BEACH HAVEN RD 96_RC.DWG
GreensceneNZ Ltd. All rights reserved.
A:145 Dominion Road, Mt Eden, Auckland 1446. P:0508 LANDSCAPE W:www.greenscenenz.com





BASE PLAN PROVIDED BY BREWER DAVIDSON | 2022-09
DISCLAIMER: THIS CONCEPT IS SUBJECT TO FURTHER PLANNING, SURVEYING AND ENGINEERING FEASIBILITY INVESTIGATIONS.
THIS DOCUMENT MAY BE DERIVED FROM INACCURATE SOURCE INFORMATION.
VERIEY & CHECK ALL DIMENSIONS & CONDITIONS &/OR OMISSIONS PRIOR TO CONSTRUCTION
ALL IMAGES USED ARE FOR ILLUSTRATIVE PURPOSES ONLY. IMAGES ARE INDICATIVE OF THE FORM, QUALITY, AND STYLE
OF THE PLANT OR MATERIAL AND MAY NOT REPRESENT WHOLLY THE ACTUAL IMPROVEMENTS AND FURNISHINGS AT A DEVELOPMENT
INDIVIDUAL FEATURES AND COLOURS MAY VARY, AS MAY LAYOUTS. PLANTS MAY ALSO BE SUBJECT TO AVAILABILITY



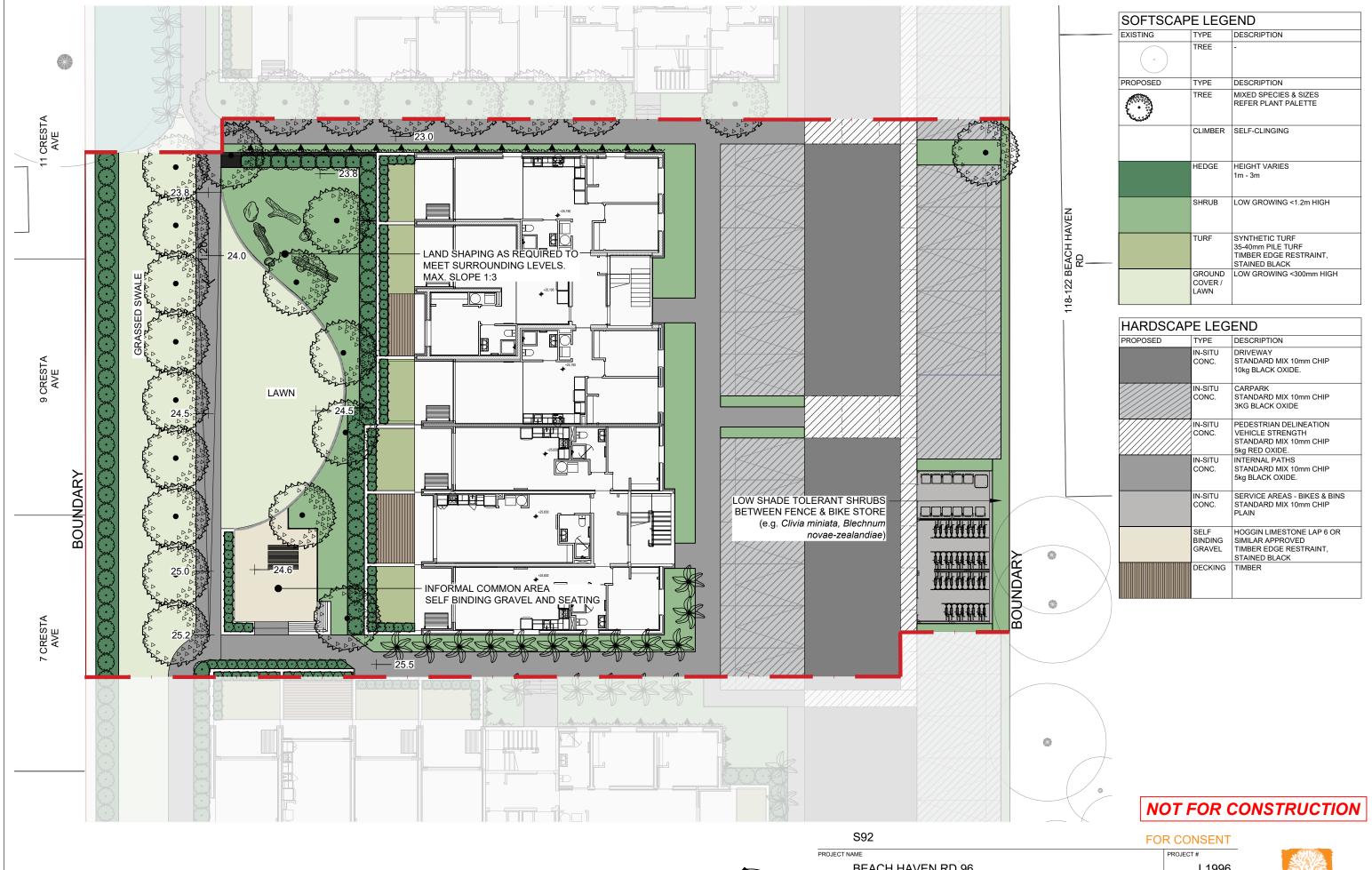


FILE L:\PROJECTS\DA-SILVA - BEACH HAVEN RD 96\DRAWINGS\CAD\L1996 BEACH HAVEN RD 96_RC.DWG

GreensceneNZ Ltd. All rights reserved.

A:145 Dominion Road, Mt Eden, Auckland 1446. P:0508 LANDSCAPE W:www.greenscenenz.com





BASE PLAN PROVIDED BY BREWER DAVIDSON | 2022-09
DISCLAIMER: THIS CONCEPT IS SUBJECT TO FURTHER PLANNING, SURVEYING AND ENGINEERING FEASIBILITY INVESTIGATIONS.
THIS DOCUMENT MAY BE DERIVED FROM INACCURATE SOURCE INFORMATION.
VERIFY & CHECK ALL DIMENSIONS & CONDITIONS & WOR OMISSIONS PRIOR TO CONSTRUCTION
ALL IMAGES USED ARE FOR ILLUSTRATIVE PURPOSES ONLY. IMAGES ARE INDICATIVE OF THE FORM, QUALITY, AND STYLE
OF THE PLANT OR MATERIAL AND MAY NOT REPRESENT WHOLLY THE ACTUAL IMPROVEMENTS AND FURNISHINGS AT A DEVELOPMENT
INDIVIDUAL FEATURES AND COLOURS MAY VARY, AS MAY LAYOUTS. PLANTS MAY ALSO BE SUBJECT TO AVAILABILITY



PROJECT NAME			PROJECT#	
BEACH HAVEN RD 96				
PLOT DATE 06	.09.2022	DWG#		
SCALE @ A3	1:200	ı	204	
CHECKED	JN			
DRAWN	GH	REV	Ø 2022-09-06	
	SCALE @ A3 CHECKED	CHECKED JN	PLOT DATE 06.09.2022 SCALE @ A3 1:200 CHECKED JN	

FILE L:\PROJECTS\DA-SILVA - BEACH HAVEN RD 96\DRAWINGS\CAD\L1996 BEACH HAVEN RD 96_RC.DWG

GreensceneNZ Ltd. All rights reserved. A:145 Dominion Road, Mt Eden, Auckland 1446. P:0508 LANDSCAPE W:www.greenscenenz.com



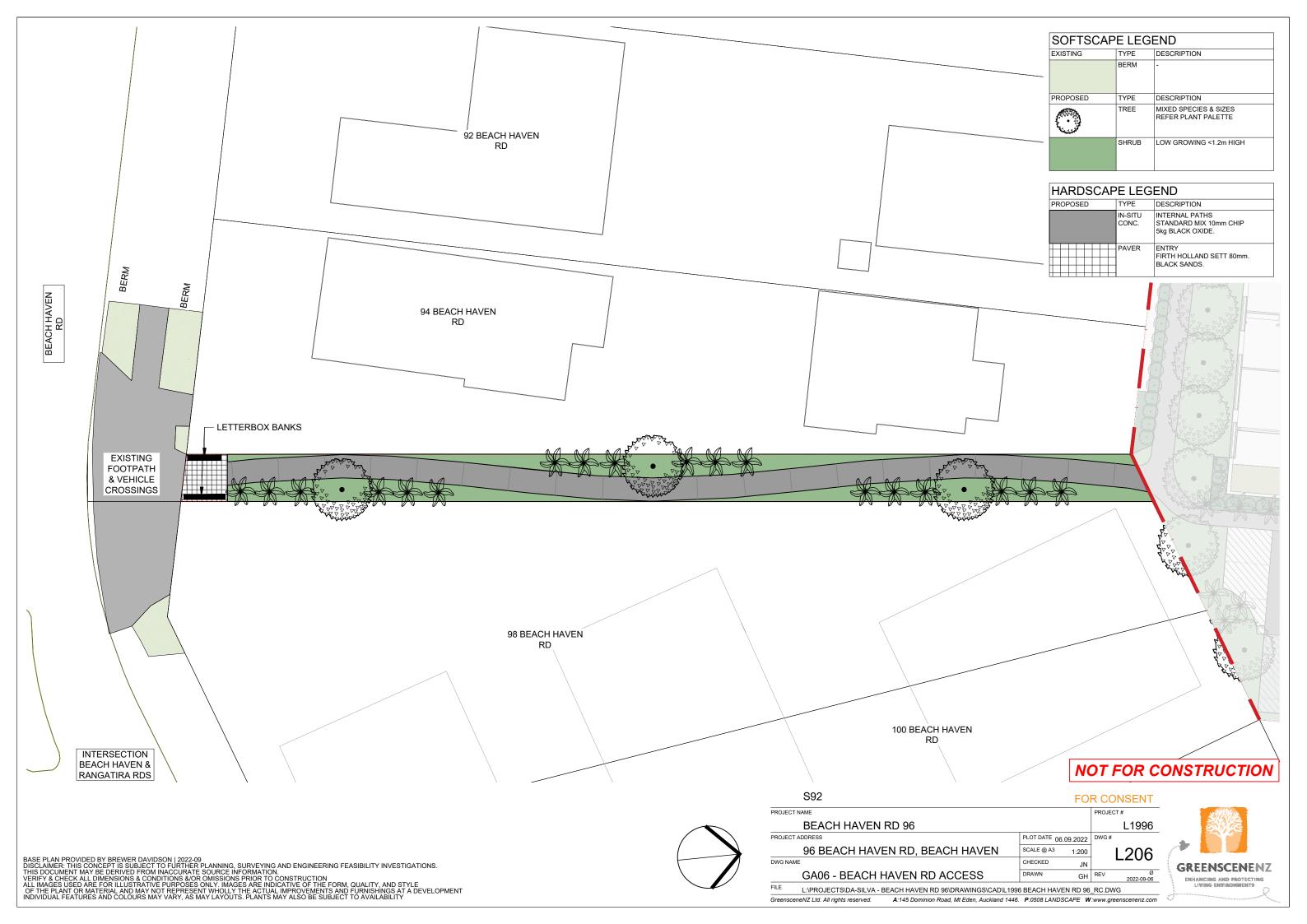


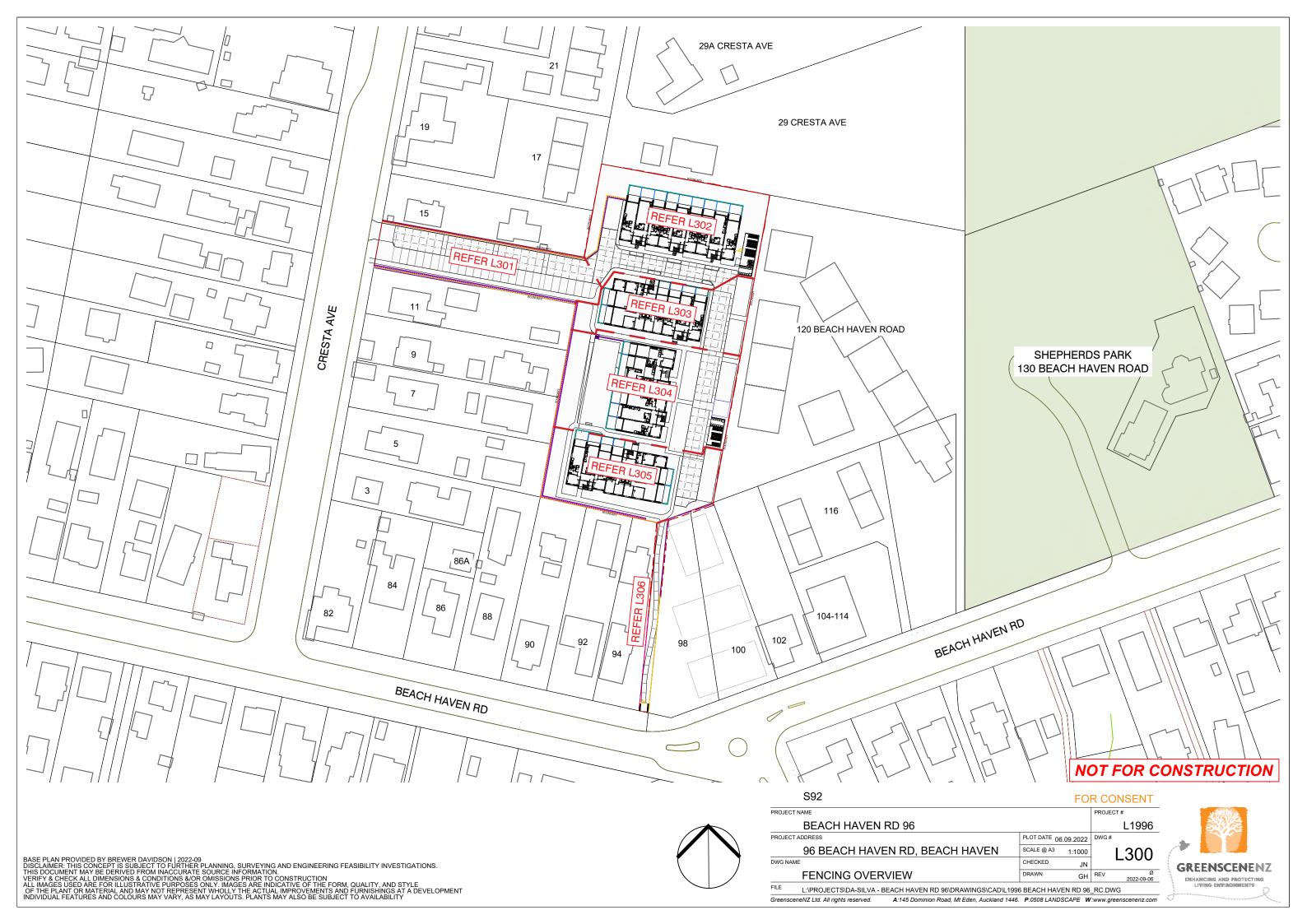
BASE PLAN PROVIDED BY BREWER DAVIDSON | 2022-09
DISCLAIMER: THIS CONCEPT IS SUBJECT TO FURTHER PLANNING, SURVEYING AND ENGINEERING FEASIBILITY INVESTIGATIONS.
THIS DOCUMENT MAY BE DERIVED FROM INACCURATE SOURCE INFORMATION.
VERIFY & CHECK ALL DIMENSIONS & CONDITIONS &/OR OMISSIONS PRIOR TO CONSTRUCTION
ALL IMAGES USED ARE FOR ILLUSTRATIVE PURPOSES ONLY. IMAGES ARE INDICATIVE OF THE FORM, QUALITY, AND STYLE
OF THE PLANT OR MATERIAL AND MAY NOT REPRESENT WHOLLY THE ACTUAL IMPROVEMENTS AND FURNISHINGS AT A DEVELOPMENT
INDIVIDUAL FEATURES AND COLOURS MAY VARY, AS MAY LAYOUTS. PLANTS MAY ALSO BE SUBJECT TO AVAILABILITY



L:\PROJECTS\DA-SILVA - BEACH HAVEN RD 96\DRAWINGS\CAD\L1996 BEACH HAVEN RD 96_RC.DWG GreensceneNZ Ltd. All rights reserved. A:145 Dominion Road, Mt Eden, Auckland 1446. P:0508 LANDSCAPE W:www.greenscenenz.com







PLANT SCHEDULE

SHRUB AREAS	CODE	BOTANICAL NAME	COMMON NAME	SIZE	SPACING	QTY
		AMENITY - HEDGE				306.8 m²
		-				300.0 111
+++++++ ++++++++++++++++++++++++++++++		AMENITY - SHRUB				1,082 m²
[++++++++ +++++++ +++++++++++++++++++	ART CIR ASP BUL	Arthropodium cirratum	rengarenga	2L 2L	600mm 600mm	1,002 111
	BLE KIO	Asplenium bulbiferum Blechnum novae-zelandiae	mouku kiokio	2L 2L	600mm	
	CLI MIN	Clivia miniata	Bush Lily	2L	600mm	
	COP TA5	Coprosma propingua 'Taiko'	Taiko mingimingi	2L	600mm	
	DIA DIA	Dianella caerulea	Flax Lily	2L	600mm	
	DIE GRA	Dietes grandiflora	Fortnight Lily	2L	600mm	
	HEB ORI	Hebe x 'Oratia beauty'	Oratia Beauty koromiko	2L	600mm	
	HEM S39	Hemerocallis x 'Stella Bella'	Stella Bella Daylily	2L	600mm	
	HYD MAC	Hydrangea macrophylla	Largeleaf Hydrangea	2L	600mm	
	LIG TRA	Ligularia reniformis	Tractor Seat	2L	600mm	
	LIR MUS	Liriope muscari	Lilyturf	2L	600mm	
	LOM LON	Lomandra longifolia	Mat Rush	2L	600mm	
	LOR GRE	Loropetalum chinense	Chinese Fringe Flower	2L	600mm	
	MUE SH2 PHO EM2	Muehlenbeckia astonii Phormium cookianum 'Emerald Gem'	Shrubby tororaro Emerald Gem harakeke	2L 2L	600mm 600mm	
	PHO BL6	Phormium x 'Black Rage'	Black Rage harakeke	2L 2L	600mm	
	PRA ANG	Pratia angulata	pānakenake	2L	600mm	
	PSE CO2	Pseudowintera colorata	horopito	2L	600mm	
	SOP DR4	Sophora molloyi 'Dragon's Gold'	Dragon's Gold kōwhai	2L	600mm	
	TRA JA2	Trachelospermum jasminoides	Chinese Star Jasmine	2L	600mm	
		WET GROUND				47.3 m²
	APO SIM	Apodasmia similis	oioi	2L	600mm	47.5111
	CAR SEC	Carex secta	pūrei	2L	600mm	
	COR AUS	Cordyline australis	tī kōuka	2L	1000mm	
	ISO NOD	Isolepis nodosa	Knobby Clubrush	2L	600mm	
SOD/SEED	CODE	BOTANICAL NAME	COMMON NAME	SIZE	SPACING	QTY
////// ////// //////	TUR SYN	Synthetic Turf		roll		151.9 m²
\ \ \ \ \ \ \ \ \ \ \ \ \ \ \ \ \ \ \	TUR SOD	Turf Sod	Drought Tolerant Fescue	sod		498.4 m²









Dianella caerulea







Dietes grandiflora Hebe Oratia Beauty









GREENSCENENZ ENHANCING AND PROTECTING LIVING ENVIRONMENTS

Oui	ick scota	Cordynnic ddong	allo .	10010polo 1100000
		·	NOT FOR	CONSTRUCTION
		_		

S92		FOR F	REFEI	RENCE	
PROJECT NAME			PROJECT	Г#	
BEACH HAVEN RD 96		L1996			
PROJECT ADDRESS	PLOT DATE 0	6.09.2022	DWG#		
96 BEACH HAVEN RD, BEACH HAVEN	SCALE @ A3	######		601	
DWG NAME	CHECKED	JN		_001	
INDICATIVE SHRUB PALETTE	DRAWN	GH	REV	Ø 2022-09-06	
FILE L:\PROJECTS\DA-SILVA - BEACH HAVEN RD 96\DRAWINGS\CAD\L1996 BEACH HAVEN RD 96_RC.DWG					
GreensceneNZ Ltd. All rights reserved. A:145 Dominion Road, Mt Eden, Auckland 1446. P:0508 LANDSCAPE W:www.greenscenenz.com					



Phormium Black Rage

Pratia angulata



Pseudowintera colorata







Trachelospermum jasminoides

BASE PLAN PROVIDED BY BREWER DAVIDSON I 2022-09
DISCLAIMER: THIS CONCEPT IS SUBJECT TO FURTHER PLANNING, SURVEYING AND ENGINEERING FEASIBILITY INVESTIGATIONS.
THIS DOCUMENT MAY BE DERIVED FROM INACCURATE SOURCE INFORMATION.
VERIEY & CHECK ALL DIMENSIONS & CONDITIONS &/OR OMISSIONS PRIOR TO CONSTRUCTION
ALL IMAGES USED ARE FOR ILLUSTRATIVE PURPOSES ONLY. IMAGES ARE INDICATIVE OF THE FORM, QUALITY, AND STYLE
OF THE PLANT OR MATERIAL AND MAY NOT REPRESENT WHOLLY THE ACTUAL IMPROVEMENTS AND FURNISHINGS AT A DEVELOPMENT
INDIVIDUAL FEATURES AND COLOURS MAY VARY, AS MAY LAYOUTS. PLANTS MAY ALSO BE SUBJECT TO AVAILABILITY